Best Practices for Climbing Respectfully on Indigenous Lands

Ashleigh Thompson (Red Lake Ojibwe), MA, PhD Candidate (on a leave-of-absence), Director of Tribal Collaboration at Archaeology Southwest



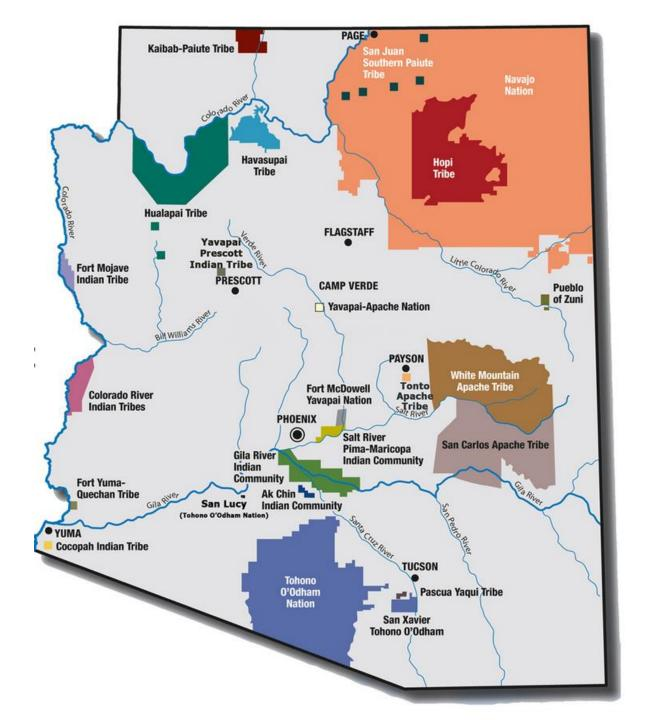


Sunshine Panel

Victimless crime?


Ute, Dine, Paiute, Hopi, and Zuni peoples

Tohono O'odham and Pascua Yaqui Lands



Indigenous Peoples of the US

5.6 million (2020 US census)
574 federally recognized Tribes with diversity
22 Nation Nations in Arizona
30% of Arizona = Tribal lands
All lands are the homelands to Indigenous peoples



A set of human footprints uncovered by researchers in White Sands National Park. According to a new study, these tracks date to between 21,000 to 23... **Read More** PHOTOGRAPH BY DAN ODESS

HISTORY & CULTURE | NEWS

Stunning footprints push back human arrival in Americas by thousands of years

The tracks at New Mexico's White Sands National Park are upending past assumptions on when humans first ventured into North and South America. "But for the removal and exclusion of Tribes from large swaths of their traditional territories, there would be no public lands." -Monte Mills and Martin Nie

Yosemite National Park, Ahwahnechee

Oak Flat and Cochise, Nde (Apache)

Glacier National Park, Pikuni (Blackfeet)



Place-Based Peoples

Origin Stories Oral Histories Place-based ceremonies Land-based praxis



Al Momaday's (Kiowa) illustration of Bear Lodge Butte.

Relationship, Responsibility, Reciprocity, and Redistribution

The four Rs of respectful recreation

Relationship

"Relationship is the kinship obligation, the profound sense that we human beings are related, not only to each other, but to all things, animals, plants, rocks—in fact, to the very stuff the stars are made of. This relationship is a kinship relationship."

-LaDonna Harris and Jacqueline Wasilewski

CASA Baboquivari Adopt-a-Crag Saturday, February 25 9:30 to 3:30 Details at registration link



Responsibility

"Forget your rights and remember your responsibilities!"

-Anishinaabe Elder

STATEMENT: Access Fund Responds to Proposed Closure of Climbing at Massacre Rocks

10/26/2022

STATEMENT: Access Fund Responds to Proposed Closure of Climbing at Massacre Rocks

On October 26, the Bureau of Land Management (BLM) released its final Environmental Impact Statement regarding Massacre Rocks, Idaho. The decision will close climbing in the 3,846-acre American Falls Archaeological District, which is listed on the National Register of Historic Places, to protect cultural and historic resources important to the Shoshone-Bannock people. Climbers can still access extensive climbing opportunities on adjacent federal and state lands.

"As climbers, we honor and respect Indigenous people who have cared for the land since time immemorial and continue to do so today," **says Access Fund Executive Director Chris Winter.** "This is a special and unique place, and we urge the climbing community to respect the decision proposed by the Bureau of Land Management."

Reciprocity

"I always stress respect. Everything is a sacred, living entity. Everything has a spirit. If for whatever reason you have to take something, then you are to give an offering. Take only what you need. Every place you go should be better when you leave."

-Ramon Riley, White Mountain Apache



Redistribution

"Wealth among traditional people is measured by having enough to give away."

-Robin Wall Kimmerer, Potawotomi

the gear fund 219 posts collective ollowin

Before & After



Info

POSTS

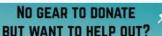
Items We Acc...



thegearfundcollective Follow Message

3,546 followers 323 following

redistributing outdoor gear 🔆 free of charge 🔆 in a mutual aid framework. Black/Indigenous/People of Color/LGBTQ+/Adaptive folks prioritized. SLC UT. linktr.ee/gearfundcollective



I TAGGED

The Goods

SEND US \$\$\$ ALL FUNDS GO TO SHIPPING **ITEMS SO THIS INITIATIVE** CAN BE ENTIRELY COST FREE TO THE COMMUNITIES WE SERVE

VENMO: @GEARFUNDCOLLECTIVE

WE DO ASK PEOPLE TO LET US KNOW WHAT COMMUNITIES THEY IDENTIFY WITH

...

HOWEVER

YOU DO NOT HAVE TO **DISCLOSE YOUR** IMMIGRATION STATUS TO US EVER



A HALLAN

82





SaveHistory.org

SaveHistory.org is an

outreach campaign that supports the movement to end archaeological resource crime on Tribal lands and **Peter** American Indian history.

OUR GOALS

VEECT archaeological resource crimes through site monitoring and community reporting

Kespinp to reported crimes and investigate swiftly and effectively and **Kestoke** damaged sites

PREVENT archaeological resource crime by centering Tribal perspectives on the value of ancestral sites Working alongside our partners, we bring looters and vandals to **Justice** and return artifacts and belongings to their rightful owners.

We raise **AWARENESS** of the educational, spiritual, and scientific importance of archaeological sites and cultural landscapes, especially in Arizona, southern California, Nevada, New Mexico, and Utah.

It depends

Can I climb on tribal land?

Waw Giwulk, Tohono O'odham land

Ideas for being a good relative/climber

Research restrictions or closures

Investigate local Tribal protocols


- Know whose lands you're on
- Think twice before using Indigenous-themed names, jokes, and comments
 - No cultural appropriation
- Stewardship (leave no trace)

Appoint and recommend Indigenous employees, speakers, etc.

Support Indigenous activism

Hire Native guides & buy Native

Invite Indigenous people to your events, gatherings, and more. Pay them for any labor.



LEARN MORE

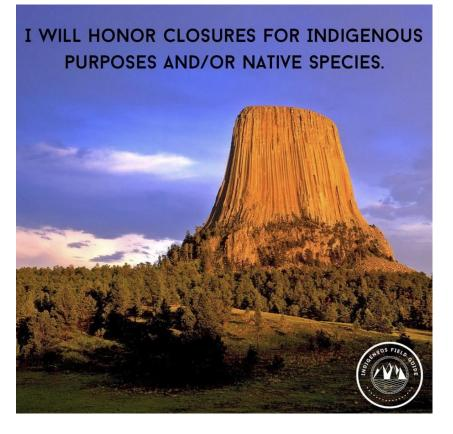
REDISTRIBUTION

Indigenous Womxn Climb Indigenous Women Hike Indigenous Field Guide Native Women's Wilderness Native Women Running Seeding Sovereignty Native Power Rangers

Save History

Indian Land Tenure Foundation

The Gear Fund Collective Utah Diné Bikéyah Save Oak Flat Rising Hearts (race org) Brown Girls Climb



Questions or comments?